## The Next Big Idea: Great Rivers National Park









## AltonWorks is Transforming Historic Downtown Alton into a Vibrant, Walkable, and Innovative Place to Live, Work, Eat, and Play









## Let's Work Together to Transform Riverfront Park into a Family-Friendly Outdoor **Recreation Destination**

















# Here's Riverfront Park Today





## Let's Use Innovative **Riverfront Development** Principles to Create a Place People Love

1) Showcase the river's history 2) Activate the riverfront but preserve the view shed **3)** Connect the community to the river 4) Engage with the water





5) Connect seamlessly along the riverfront and into downtown 6) Restore the environment 7) Use high-quality materials and sustainable design





## AltonWorks Proposes a New Vision for **Riverfront Park**



### 1 - Improve Cruise Ship Mooring Area & Amenities



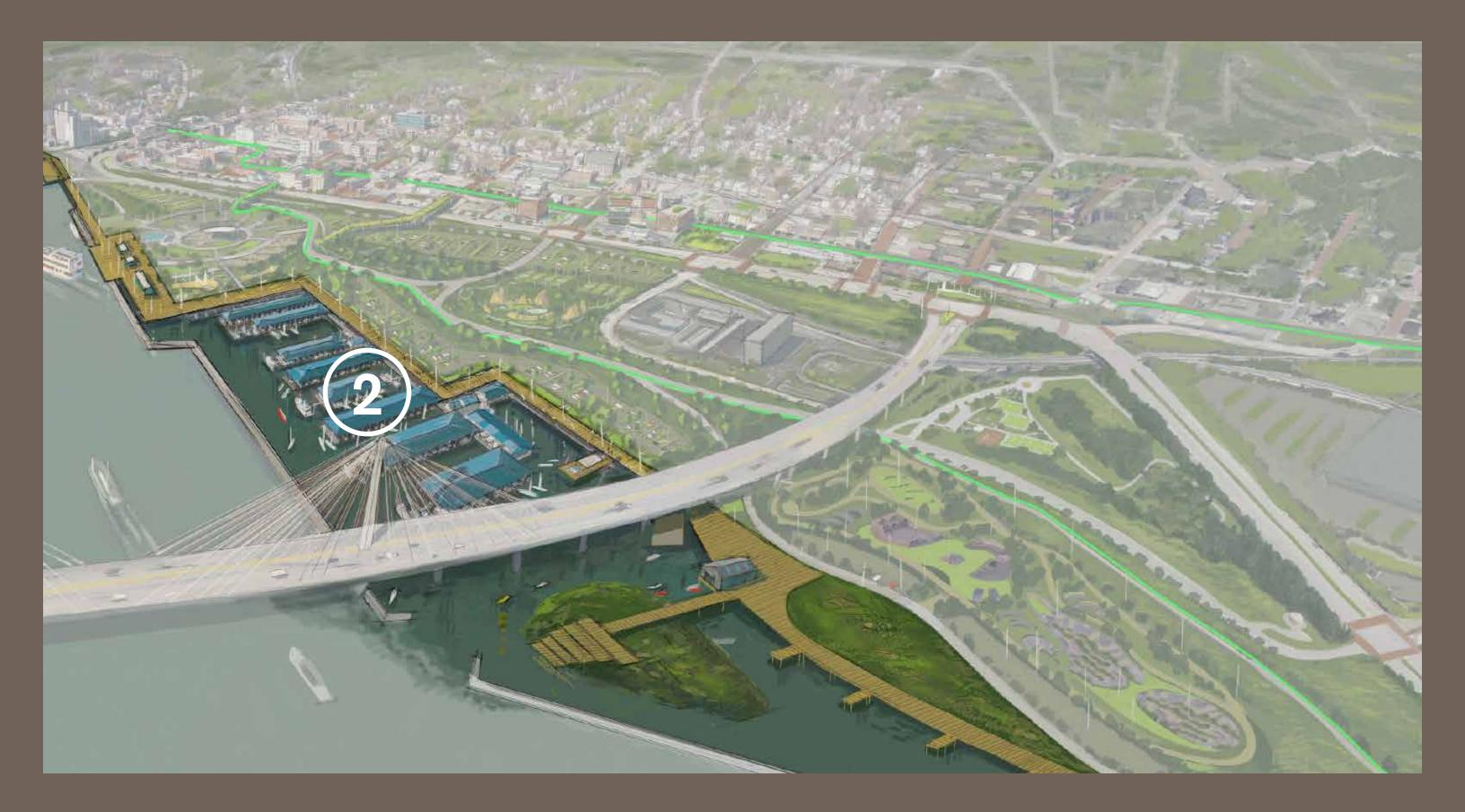
### 1 - Food and Beverage Stands, Information Kiosks




### 1 - Bike and EV Rentals, Signage, and Public Art



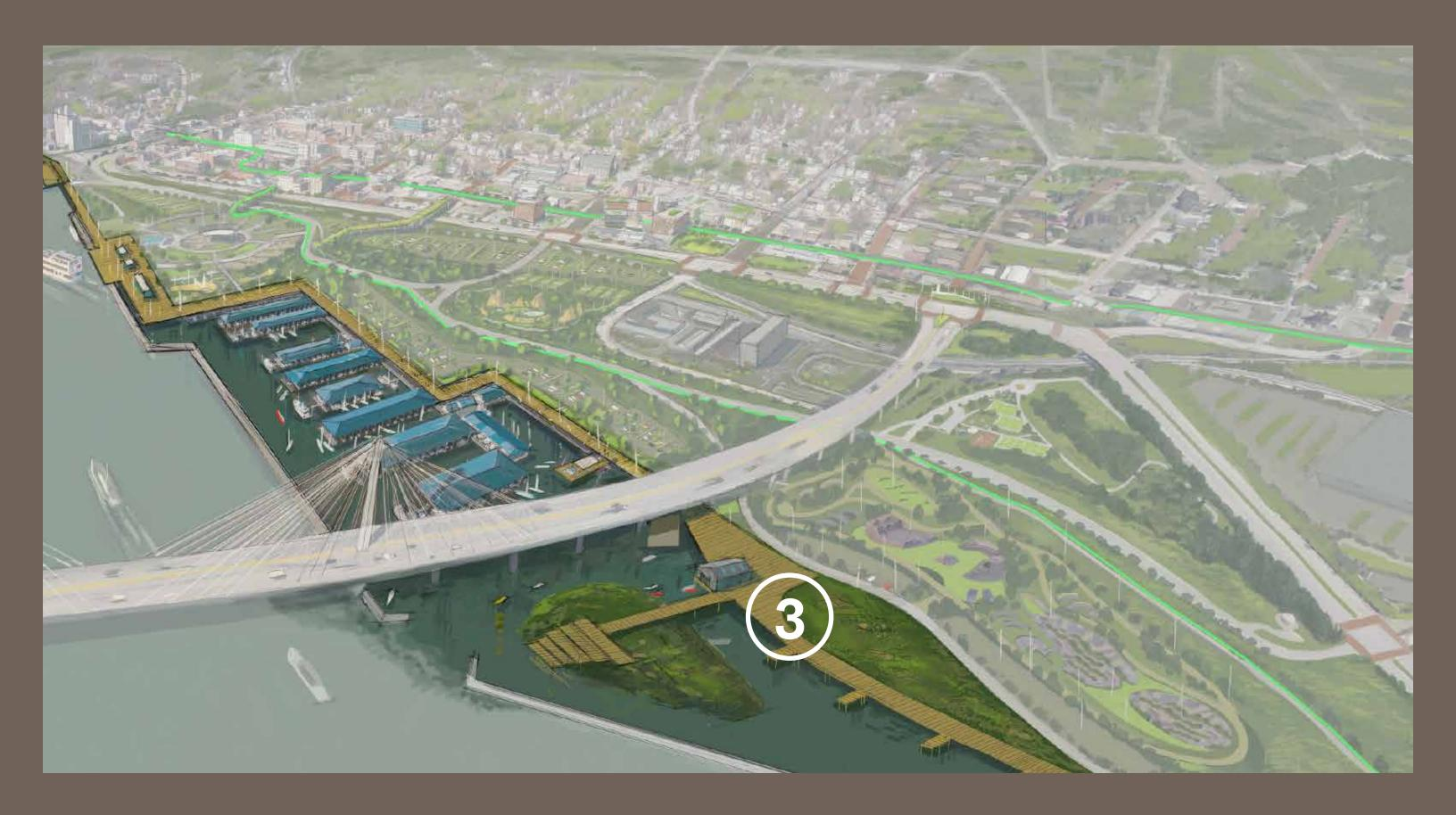
### 2 - Make Updates to the Marina




### 2 - Better Restrooms, Restaurant with Great Views



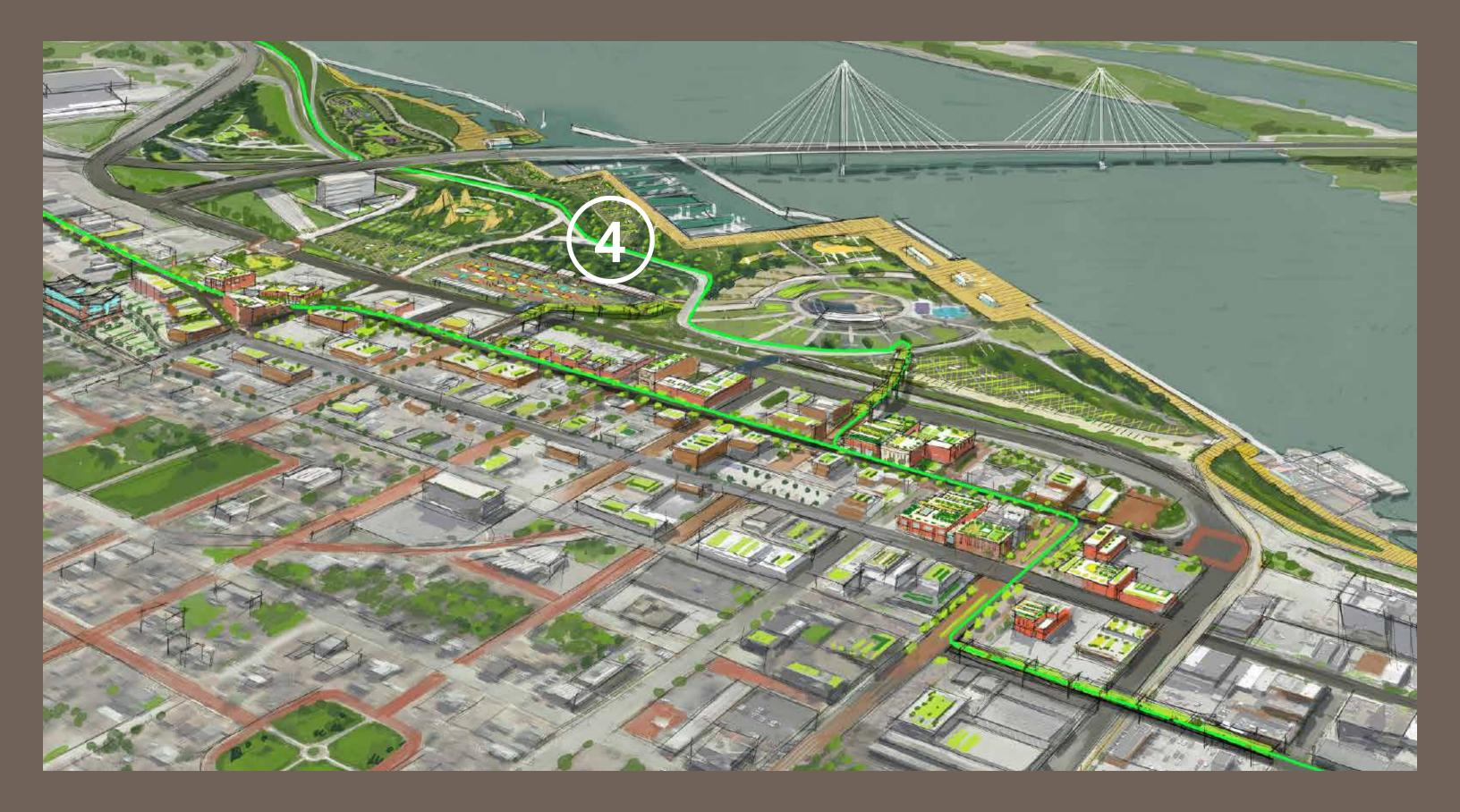
### 3 - Add Concrete Boardwalk Along the Riverfront



### 3 - Access to Water, Kayaks, Canoes, and Fishing



### 4 - Connect Riverfront & Downtown with Bike Trails



### 4 - Make Biking and Walking Safe, Easy, and Fun



## 5 - Activate the Great Lumber Site for Family Fun



### 5 - Basketball, Pickleball, Climbing, and Lots of Fun



### **Recommended Site for Landside Argosy Casino**



## Riverfront Park Next Steps: City of Alton and the Army Corps of Engineers to Work Together on a Master Plan

## The Next Big Idea: AltonWorks Proposes the Great Rivers National Park










### The Mississippi River is a Significant, National Icon

### Major, historic transportation route, water source for millions, diverse wildlife habitat



### Surrounding Public Lands are Used in Many Ways


Crucial for agriculture with fertile soil, and outdoor recreation with rivers and forests



### Many Ways vers and forests

### **Threats and Challenges**

- Fragmentation: disrupts habitats, increases pressure on budgets and land management
- Invasive species
- Pollution
- Poorly planned growth and encroachment
- Population growth: second-largest concentration in Illinois after Chicago



# Examples of Similar National Parks

New River Gorge National Park, West Virginia

**Mississippi National River & Recreation Area, Minnesota** 

### New River Gorge National Park, West Virginia

70,000 acres along 53 miles of the New River from Bluestone Dam to Hawk's Nest Lake

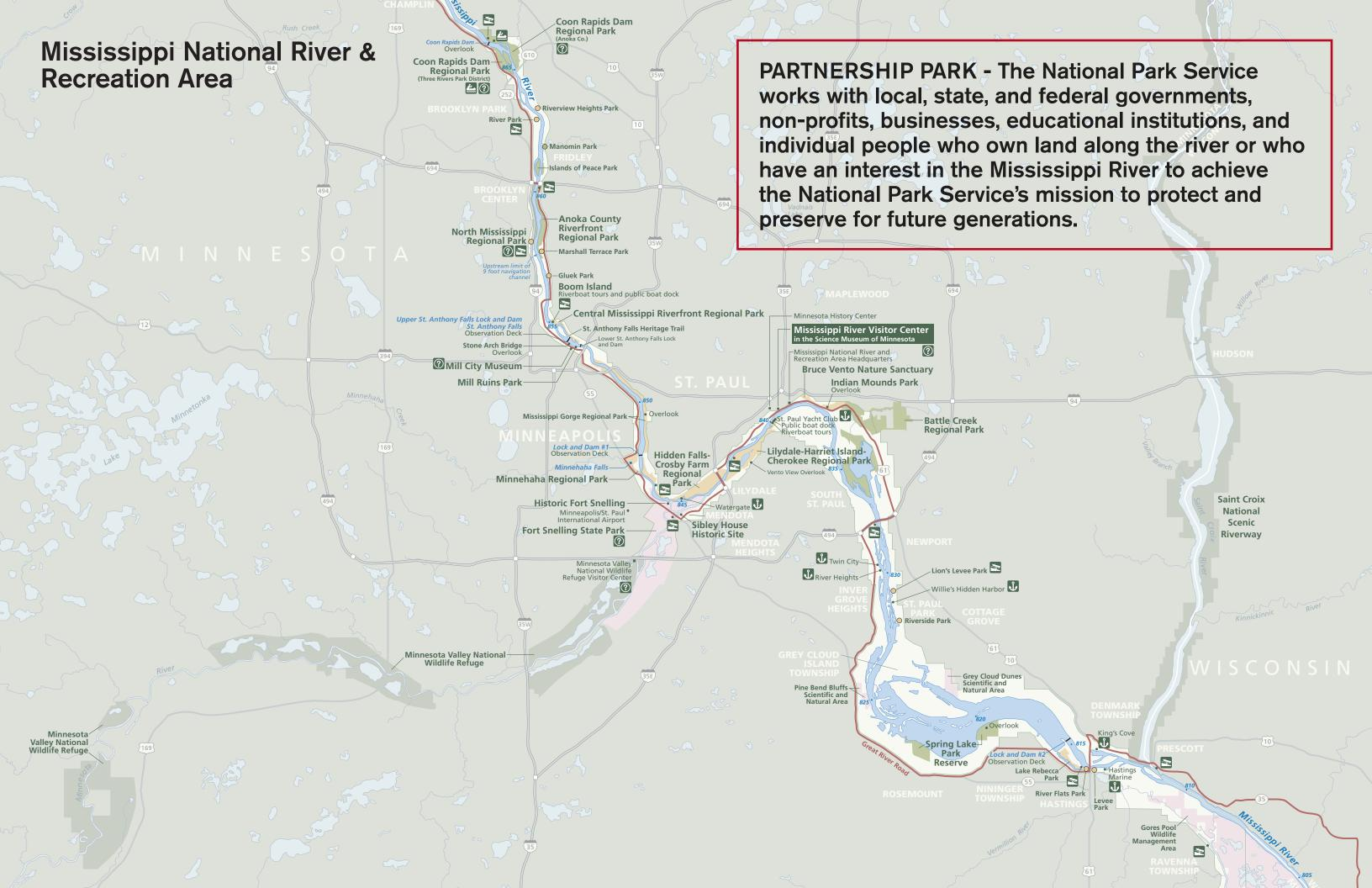


### **/irginia** to Hawk's Nest Lake

### **Mississippi National River & Recreation Area**

72-mile long park in Minneapolis, MN for fishing, boating, birdwatching, and canoeing





# **Great Rivers National** Park Would Preserve and Protect the Iconic Mississippi River and its Confluences with the Missouri and llinois Rivers

Within This Area There are Thousands of Acres Already Under Federal, State, and Local Jurisdictions -All Public Lands




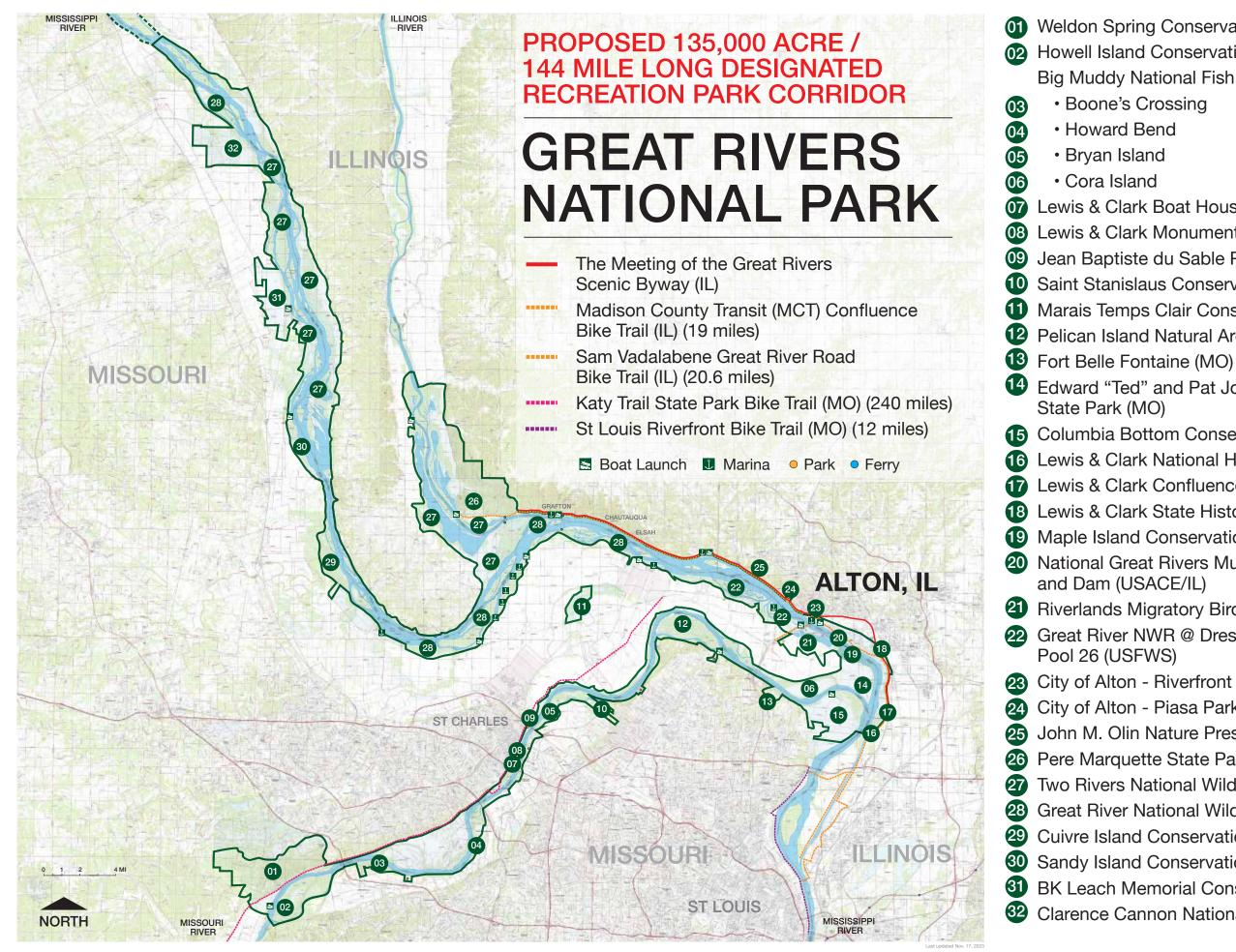
# Bring Them Under the National Park Service Management -Consistent Trails, Interpretives, Amenities, Marketing, Maintenance, and Funding



### **Proposed Great Rivers National Park**

135,000 acre, 144 mile designated recreation park corridor and beacon of sustainability





Weldon Spring Conservation Area (MO) Howell Island Conservation Area (MO) Big Muddy National Fish & Wildlife Refuge (USFWS - MO): Boone's Crossing Lewis & Clark Boat House and Museum (MO) Lewis & Clark Monument (MO) Jean Baptiste du Sable Park (MO) **10** Saint Stanislaus Conservation Area (MO) Marais Temps Clair Conservation Area (MO) 12 Pelican Island Natural Area (MO) 4 Edward "Ted" and Pat Jones Confluence Point G Columbia Bottom Conservation Area (MO) Lewis & Clark National Historic Trail (NPS) Lewis & Clark Confluence Tower (IL) 18 Lewis & Clark State Historic Site - Camp DuBois (IL) 19 Maple Island Conservation Area (USACE - MO) National Great Rivers Museum & Melvin Price Lock **21** Riverlands Migratory Bird Sanctuary (USACE/MO) 22 Great River NWR @ Dresser Island and West Alton 23 City of Alton - Riverfront Park (IL) 24 City of Alton - Piasa Park (IL) John M. Olin Nature Preserve / Hoffman Gardens (IL) Pere Marquette State Park (IL) 27 Two Rivers National Wildlife Refuge (USFWS) Great River National Wildlife Refuge (USFWS) Cuivre Island Conservation Area (MO) 30 Sandy Island Conservation Area (MO) 3 BK Leach Memorial Conservation Area (MO) Clarence Cannon National Wildlife Refuge (MO)

# National Parks Bring in Billions of Dollars in Positive Economic Development


# Alton Would Become the Hub and Gateway for Great Rivers National Park Bringing Tremendous Economic **Benefits and New Jobs** to the Region



### Great Rivers National Park Becomes the "Third Coast," Drawing Tourists and New Residents







"This National Park designation would be a great opportunity for Madison County." Chairman Kurt Prenzler, Madison County Illinois

# "Some ideas are just a 'no brainer.'" Mike Morrow, Mayor of Grafton



## A Call to Action: Designating a National Park

Preserving National Significance for Future Generations

# National Park Service Process

### Submit Formal Request for a Reconnaissance Survey to Assess Park Potential



# Criteria for National Parks National Significance Resource Evaluation Suitability Feasibility



# National Significance: A) Outstanding example of a particular type of resource







# National Significance: B) Exceptional illustration of our Nation's natural and cultural themes

# <image>

#### Lewis and Clark Memorial at Confluence Tower





### National Significance: C) Superlative opportunities for recreation or scientific study

Walking and Biking Path



#### Pere Marquette State Park







# National Significance: D) High degree of integrity as a true and accurate example of the resource



### **Resource Evaluation: Natural Areas**

Decurrent False Aster

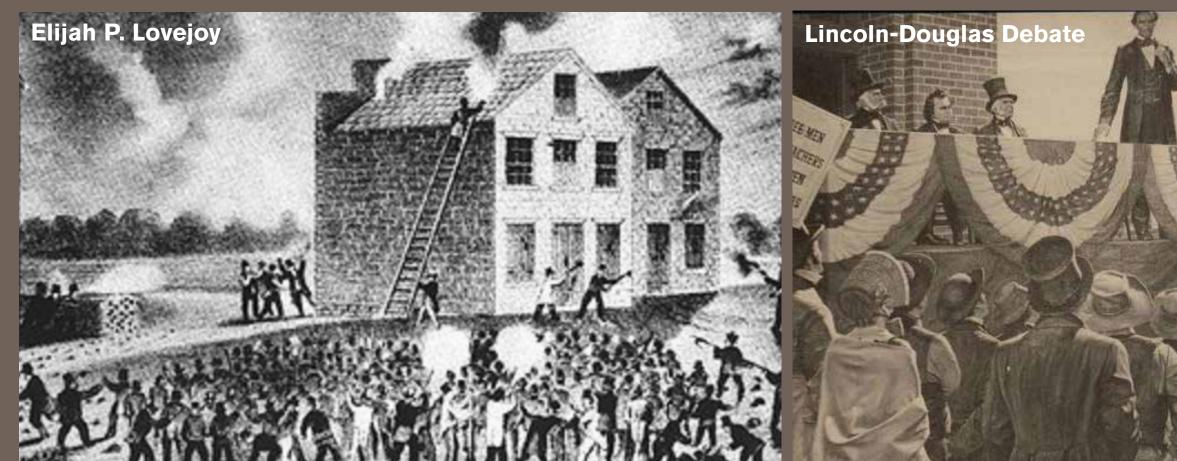





#### **Marais Temps Clair Conservation Area**



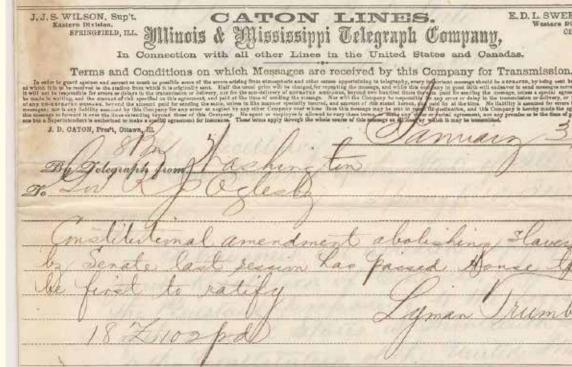
### **Resource Evaluation: Cultural Areas**



#### **Underground Railroad Tunnel in Alton**



#### 13th Amendment Telegraph, go again on the 1" Fray 1865 Andi.




tward the star ! Empire takes its way The guile link on to L

E.D.L. SWEET, Sup'L HIGAGO, TLL

### **Resource Evaluation: Cultural Areas**

#### Huckleberry Finn by Mark Twain




Lewis & Clark State Historic Site - Camp River DuBois





Military Memorial in Grafton





### Suitability: Represents a unique theme or resource



### Feasibility: All lands are public; establish a Trust

Big Muddy National Fish and Wildlife Refuge



# Let's Raly Public Support for Great Rivers National Park